

Year : 2015-2016.

Geology comprises the study of the solid Earth and the process by which it evolves. Geologists help provide primary evidence for plate tectonics and the history of life on Earth. In modern times, geology is used for mineral and hydrocarbon exploration and for evaluating water resources. The system helps scientists understand natural hazards and recurring environmental problems.

The age of the Earth is approximately 4.54 billion years old. The natural structures observed on our planet allow geologists, archeologists, and historians to understand environmental events and their impact on humans.

This research will examine some geological discoveries that have made headlines in the geological world. The events have all occurred in the last 15,000 years, which is recent in terms of the geologic time scale.



#### \rm Mahuika Crater

In 2003, a member of the Holocene Impact Group named Dallas Abbott and her colleagues from the Lamont-Doherty Earth Observatory of the Columbia University published a paper that identified the location of a submarine crater on the southern edge of the New Zealand continental shelf, just south of the Snares Islands, 120km southwest of Stewart Island. It was given the name Mahuika crater. The crater is  $20 \pm 2$  kilometers wide and over 153 meters (501 feet) deep. Based on elemental anomalies, fossils, and minerals, Abbott argues that an impact event occurred around 1443

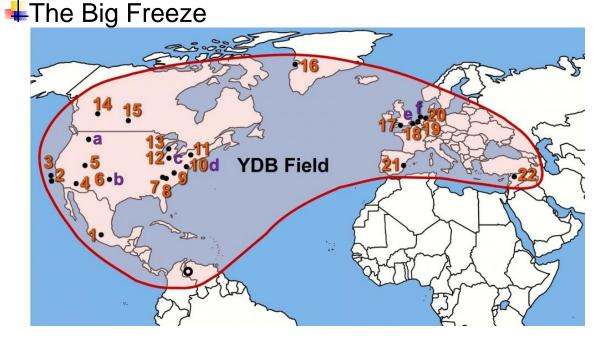
AD. (568 years ago). A later study by Edward Bryant placed the impact date on February 13, 1491.

Around the year 1400, the natives of New Zealand abandoned their southern coastal settlements and moved inland. A large number of volcanic eruptions occurred in New Zealand during the 15th century. Rangitoto Island was formed in the Hauraki Gulf near Auckland. A collection of animal species became extinct in New Zealand towards the end of the 15th century, including the moa, which were eleven species of flightless birds, the giant Haast's Eagle, and the flightless predatory Adzebills.

Researchers were attracted to the area after it was discovered that a large collection of beach sand is present on Stewart Island 220 meters (721 feet) above sea level at Hellfire Hut and 150 meters (492 feet) above sea level at Mason Bay. In eastern Australia, there are megatsunami deposits with maximum run-ups of over 130 meters (426 feet) and a C-14 age of 1500 AD. Megatsunami deposits also occur on the eastern side of Lord Howe Island in the middle of the Tasman Sea, implying a source crater further east, which is towards the Mahuika crater.

The largest historical earthquakes on record have produced a maximum tsunami range of 40 to 60 meters (131-196 feet). Abbott et al. has suggested that a bolide impact, including the collision of a large meteorite, asteroid, comet, or other celestial object, would explain both the geological and anthropological evidence better than an earthquake. The most reliable and widespread evidence found at the site are natural glass rocks called tektites. Tektites form when a massive impact liquefies its target and sends melt into the atmosphere. The Mahuika tektite field contains glassy tektites that appear orange, light green, and clear in visible light. Tektites have been found over 220 km from the crater.

Wollongong University geographer Ted Bryant believes the tsunami may have reached the coast of New South Wales, where he has found evidence of waves up to 130m high that hit about AD 1500. Australian author Gavin Menzies has claimed that a mega-tsunami could have caused the destruction of all but one of 100 ships he says were dispatched by China to circumnavigate the globe in AD 1421. The New Zealand tsunami expert Dr James Goff disagrees with the claims and says there is no evidence that an impact event occurred so recently. The discovery of the Mahuika crater remains a controversial subject.



was a geologically period of cold climatic conditions and drought that began in 10,800 BC (12,811 years ago). The cause of the Big Freeze has been a controversial subject. Nothing of the size, extent, or rapidity of the climate change has been experienced since. The Big Freeze replaced the forest land in Scandinavia with glacial tundra. It caused the level of snow accumulation in the mountains to increase and the North American Clovis culture disappeared after the event. The climate change is correlated with the extinction of Pleistocene megafauna.

A collection of geologists have claimed the Big Freeze was caused by the collapse of the North American ice sheets, while others have supported the Younger Dryas impact hypothesis. The impact hypothesis claims that a large air burst or impact event initiated the Younger Dryas cold period. The evidence discovered for an impact event includes a charred carbon-rich layer of soil that has been uncovered at some 50 Clovis-age sites across the North American continent. The layer contains unusual materials, including metallic micro spherules, carbon spherules, magnetic spherules, iridium, charcoal, soot, and fullerenes enriched in helium. The material was found at the very bottom of the "black mat" of organic material that marks the beginning of the Younger Dryas period.

In January 2009, transmission electron microscopy evidence was recovered showing nanodiamonds in the Earth layer around the time of the Big Freeze. The evidence was published in the journal Science. The article suggests that the diamonds provide strong evidence for the Earth's collision with a rare swarm of carbonaceous chondrites or comets at the onset of the Younger Dryas cool interval. The event produced multiple airbursts and possible surface impacts, with severe repercussions for plants, animals, and humans in North America. It has been suggested that this impact event brought about the extinction of North American large mammals, including camels, mammoths, the giant short-faced bear and numerous other species.

The evidence for an impact event in North America has been dismissed by most geologists and historians. Specialists have studied the claim and concluded that there was never such an impact, in particular because various physical signs can't be found. A collection of the impact signatures have not been corroborated by independent tests. Of the twelve original lines of evidence, seven have proven to be non-reproducible. The hypothesis is no longer considered viable in the scientific community. However, it remains a controversial topic.

## Flims Rockslide

The Flims Rockslide is the biggest landslide known to have occurred in the Alps. The effect of the slide is still widely visible today. It moved some **12 km3** (2.9 cu mi) of rock. The top of the slide can be found at 2,700 meters (8,858 ft) above sea level north of Flims at Mount Fil de Cassons. The fallen rock is limestone dating from the Mesozoic, including Mergel. The angle of slide is only 20-25 degrees. The falling debris formed a **dam** on the **Vorderrhein River** and created a **lake** in the Ilanz area. The river Rhine eventually crossed the debris field in an area named **Ruinaulta**.



A geologist named Clemens Augenstein performed a collection of tests at the site. He studied sediment found embedded in the limestone dust. Using carbon dating, the limestone dust was found to be 10,055 years old (plus/minus 195 years). This puts the slide around 8000 BCE. A second source of identification was found in the wood discovered inside the debris, some 2 miles (3.2 km) upstream of the mouth of river Rabiusa. The wood was identified as coming from the Fil de Cassons area. Tests confirmed a carbon date of approximately 10,000 years.

After the Flims Rockslide, most of the water escaped through the upper section of the debris. The event created rivers and lakes that have been gradually disappearing. One example is a lake named **Caumasee**, which is near Flims, in the Grisons, **Switzerland**. The lake is located in a huge forest and the water level varies according to underground flow. The landslide forced the river Rhine to create the Ruinaulta canyon and shaped the huge forest land surrounding Flims. The area is a haven for wildlife and is protected by cliffs

several hundred meters high. The structures are beautiful and accessible by Rhaetian Railways. The destination is a popular place for rafting.

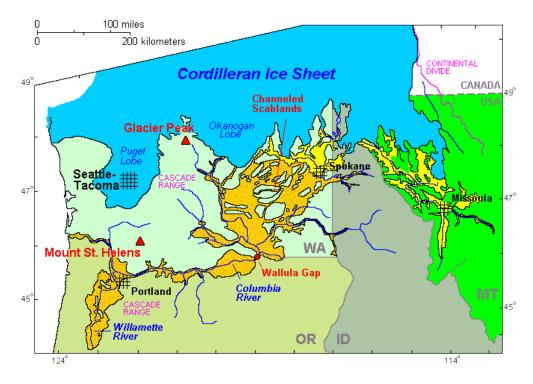
### Missoula Floods

The Missoula Floods refer to the cataclysmic floods that swept across eastern Washington State and down the Columbia River Gorge at the end of the last ice age. In the 1920s, geologist J Harlen Bretz became the first person to identify the floods. He was interested in the unusual erosion features located in the Columbia River Plateau. In 1923, Bretz published a paper which showed that the channeled scablands in eastern Washington were caused by massive flooding. It has been realized that approximately 15,000 years ago a branch of the **Cordilleran ice sheet** moved out of Canada into the Idaho panhandle region. At that location it formed a 2,000 feet (610 m) high ice dam that blocked the mouth of the Clark Fork River, creating glacial Lake Missoula.



As the depth of the water in Lake Missoula gradually increased, the pressure at the bottom of the lake lowered the freezing point below the temperature of the ice dam. This allowed liquid water to seep into the cracks present in the dam. After a rupture occurred, the area experienced a tremendous flood. As the water emerged from the Columbia River gorge, it backed up again near Kalama, Washington. The flooding created temporary lakes at an elevation of more than 400 ft (120 m), covering the Willamette Valley to Eugene, Oregon and beyond.

During the floods, the Columbia River channel downstream was blocked by the **Okanogan lobe of the Cordilleran**, sending water into Glacial Lake Columbia. As a result the water could not continue down the Columbia River, being forced instead **to flood** over the **highlands of Eastern Washington**, vastly transforming the landscape by forming the Grand Coulee, Moses Coulee, the Channeled Scablands, Dry Falls, Palouse Falls and many similar features. The cycle weakened the ice dam so much that it could no longer support the pressure of the water behind it, and eventually failed catastrophically. Over a period (13,000-15,000 years ago), the ice dam failure and flood was repeated 40-60 times, leaving a lasting mark on the landscape. **Lake-bottom sediments** deposited by the Missoula Floods are the primary reason for the agricultural richness of the Willamette Valley.



The maximum flow speed of the floods approached 36 meters/second (130 km/h or 80 mph). After J.T. Pardee studied the canyon of the Flathead River, he estimated that flood waters reached an excess of 45 miles per hour (72 km/h). The water flow was nine cubic miles per hour, more than **ten times** the combined flow of every river in the world. Maximum discharge was about 1.3 billion gallons per second, about 1,000 times the Columbia River's current average flow. When the flood arrived at the current site of Portland, OR, it was still about 400 feet (121 m) above the normal river stage. The force of the water has caused a collection of scientists to assert that the cataclysmic floods must have had multiple **unidentified sources of water**. The largest known rock transported by the Missoula Floods is pictured (as you see in the

next page), located on the Ephrata Fan, near Soap Lake, Washington.

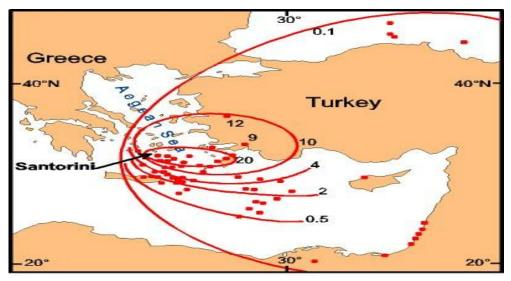


## Minoan Eruption

The Minoan eruption of Thera was a major catastrophic volcanic eruption that occurred in the middle of the second millennium BCE. It was one of the largest volcanic events in recorded history. The eruption devastated the island of Thera (also called Santorini), including the Minoan settlement at Akrotiri, as well as communities and agricultural areas on the coast of Crete. Geological evidence has indicated that the Thera volcano has erupted many times over a period of several hundred thousand years. The volcano will violently erupt then eventually collapse into a roughly circular seawater-filled caldera.

The volume of ejecta recorded during the Minoan eruption was approximately 100 km3 (24 cu mi), placing the Volcanic Explosivity Index at 6 or 7. On Santorini, there is a 60 m (200 ft) thick layer of white tephra that overlies the soil clearly delineating the ground level prior to the eruption. This layer has three distinct bands that show the different phases of the eruption. This suggests that the volcano gave the local population a few months warning. Since no human remains have been found at the Akrotiri site, this preliminary volcanic activity probably caused the island's population to flee.

During the Minoan eruption the landscape was covered by pumice sediments. In some places, the coastline vanished under thick tuff depositions, and in others coastlines were extended towards the sea. The eruption resulted in an estimated 30 to 35 km (19 to 22 mi) high ash plume which extended into the stratosphere. In addition, the magma underlying the volcano came into contact with the shallow marine embayment, resulting in a violent steam eruption. The eruption generated a 35 to 150 m (115 to 490 ft) high tsunami that devastated the north coast of Crete, 110 km (68 mi) away.



Ash from the Minoan eruption (in cm)

One method used to establish the date of the Minoan eruption was the study of tree-rings. Tree-ring data has shown that a large event interfering with normal tree growth in North America occurred during 1629–1628 BCE (3639 years ago). Evidence of a climatic event around 1628 BCE has been found in studies of growth depression of European oaks in Ireland and in Sweden, as well as bristlecone pines in California, bog oaks in England, and other trees in Germany. Crop failure in China has also been cited. The eruption devastated the nearby Minoan settlement at Akrotiri, which was entombed in a layer of pumice. It inspired Greek myths and may have caused turmoil in Egypt. The exact date of the Minoan eruption remains a controversial subject.



## Tartessos



Tartessos was a harbor city and surrounding culture on the south coast of the Iberian Peninsula (in modern Andalusia, Spain) at the mouth of the Guadalquivir River. The city appears in historical documents from Greece starting in the middle of the first millennium BC. The name Tartessos fell out of use around 2000 years ago. Historians have suggested that the city may have been suddenly lost to flooding. A large collection of discoveries have been made in the area that has helped form a picture of the Tartessian culture.

The Tartessians were rich in metal. In the 4th century BC the historian Ephorus described "a very prosperous market called Tartessos, with much tin carried by river, as well as gold and copper from Celtic lands." The people from Tartessos became important trading partners of the Phoenicians. Pausanias, writing in the 2nd century AD, gave details on the location of the city. He wrote that Tartessus (formerly known as Baetis) is a river in the land of the Iberians, which is running into the sea by two mouths. Between the two mouths was a city of the same name. The river formally known as the Baetis is now the Guadalquivir. Thus the site of the city of Tartessos may have been lost and buried under the shifting wetlands.

This area of the world holds some geological significance. The Guadalquivir River delta has gradually been blocked by a sandbar stretching from the mouth of the Rio Tinto, near Palos de la Frontera, to the riverbank opposite Sanlúcar de Barrameda. The land has become protected under the Doñana National Park. In 1994, UNESCO designated the park as a World Heritage Site.

UNESCO has recognized Doñana as a Biosphere reserve. It is a wetland of international importance and holds a biodiversity unique in Europe. The park contains a great variety of ecosystems. It shelters wildlife including thousands of European and African migratory birds, fallow deer, Spanish red deer, wild boar, European badger, Egyptian mongoose, and endangered species such as the Spanish Imperial Eagle and Iberian Lynx.

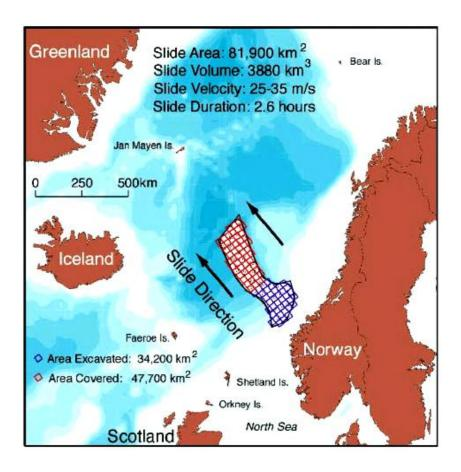
In September 1923, archaeologists discovered a Phoenician necropolis (burial ground) with human remains at the site. A large collection of artifacts were unearthed from the South-Western Iberian Bronze culture. The culture is characterized by individual burials, in which the deceased was accompanied by a knife of bronze. Tartessic artifacts linked with the Tartessos culture have been discovered, and many archaeologists now associate the "lost" city with Huelva, Spain.

Tartessos has been associated with Atlantis. Both Atlantis and Tartessos were believed to be advanced societies which collapsed when their cities were lost beneath the waves. In 2011, a team led by Richard Freund claimed to have found strong evidence for the location of Atlantis in Doñana National Park based on underground and underwater surveys. Spanish scientists have dismissed the claims. Biblical archeologists often identify a place named Tarshish in the Hebrew Bible with Tartessos.

#### Storegga Slide

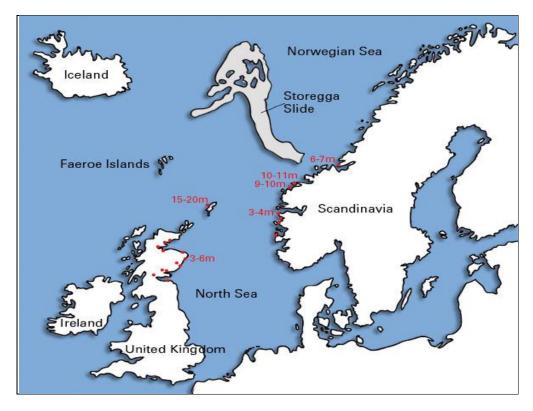
The three Storegga slides are considered to be amongst the largest known landslides. They occurred in the Norwegian Sea, at the edge of Norway's continental shelf, 100 km north-west of the Møre coast. The landslides caused a very large tsunami in the North Atlantic Ocean. Based on carbon dating of plant material recovered from sediment deposits, the latest incident occurred around 6100 BC. (8111 years ago). In Scotland, traces of the tsunami have been recorded, with sediment being discovered in Montrose Basin, the Firth of Forth, up to 80 km inland and 4 meters above current normal tide levels.

The Storegga slides have been investigated as part of the activities to prepare the Ormen Lange natural gas field, which is located on the Norwegian continental shelf. It has been determined that the triggering mechanism of the slides was likely a large earthquake, together with gases released from the decomposition of gas hydrates. One conclusion, made public in 2004, has hypothesized that the slide was caused by material built up during the previous ice age, and that a recurrence would only be possible after another ice age. A new slide in the area would trigger a very large tsunami that would be devastating for the coast around the North Sea and the Norwegian Sea.




Around the time of the last Storegga slide, geologists have identified that a land bridge existed in the area named Doggerland. Doggerland linked Great Britain with Denmark and the Netherlands across what is now the southern North Sea. Geological surveys have suggested that Doggerland was a large area of dry land that stretched from Britain's east coast across to the present coast of the Netherlands and the western coasts of Germany and Denmark. The potential for historic dry land in the area was first discussed in the early 20th century, but intensified in 1931 when a commercial trawler began to recover the remains of land mammals, including mammoths and lions. Ancient tools and weapons were also uncovered.

Doggerland is believed to have been a land mass that included lagoons, marshes, mudflats, and beaches. It was a rich hunting ground populated by Mesolithic human cultures. The area was physically submerged through a gradual rise in sea level. It has been hypothesized that coastal areas of both Britain and mainland Europe were inundated by the tsunami triggered by the Storegga slide. The event would have had a catastrophic impact on the contemporary Mesolithic population, and separated cultures in Britain from those on the European mainland. One area of Doggerland said to have been destroyed in the Storegga slide is the island of Viking Bergen, located between modern Shetland and Norway, at the boundary of the North Sea and Norwegian Sea.



 $\rightarrow$  This photo shows the water level change due to the tsunami.

Dridge of the Car



The Bridge of the Gods is a natural bridge that was created by the Bonneville slide. The Bonneville slide is a major landslide that dammed the Columbia River near present-day Cascade Locks, Oregon in the Pacific Northwest of the United States. The event is remembered in local legends of the Native Americans as the Bridge of the Gods.

The Bonneville landslide sent a large amount of debris south from Table Mountain and Greenleaf Peak, covering more than 5.5 square miles (14 km2). The debris fell into the Columbia Gorge close to modern-day Cascade Locks, Oregon, blocking the Columbia River with a natural dam approximately 200 feet (61 m) high and 3.5 miles (5.6 km) long. The impounded river formed a lake and drowned a forest of trees for about 35 miles (56 km). The Columbia River eventually broke through the dam and washed away most of the debris, forming the Cascade Rapids. Geologists have determined that debris from several distinct landslides in the same area overlap, forming what is called the Cascades landslide complex. The Bonneville landslide was the most recent, and perhaps the largest landslide of the complex.

The Cascadia fault is a subduction zone that stretches from northern Vancouver Island to northern California. It is a long fault that separates the Juan de Fuca and North America plates. The geological record of the Pacific Northwest reveals that "great earthquakes" occur in the Cascadia subduction zone about every 500 years on average, often accompanied by tsunamis. There is evidence of at least 13 events at intervals from about 300 to 900 years with an average of 590 years. The Cascadia fault is thought to be the cause of the massive Cascades landslide complex.

On January 26, 1700, a massive magnitude 8.7 to 9.2 megathrust earthquake occurred in the Cascadia subduction zone. Evidence supporting the earthquake has been gathered in the 2005 book The Orphan Tsunami of 1700, by geologist Brian Atwater. Atwater has spent much of his career studying the likelihood of large earthquakes and tsunamis in the Pacific Northwest region of North America. The earthquake produced a tsunami so large that contemporary reports in Japan noted it, allowing Atwater to assign a precise date and approximate magnitude to the earthquake.

After studying the coastline across the Pacific Northwest, Atwater found evidence that an enormous tsunami devastated the area around the year 1700. The earthquakes path and size are confirmed by evidence of a dramatic drop in the elevation of the northwest coastal land, recorded by buried marsh and forest soils that underlie tidal sediment. Atwater's team found a layer of tsunami sand on the subsided landscape. The most important clue linking the tsunami in Japan and the earthquake in the Pacific Northwest comes from studies of tree rings which show that red cedar trees killed by the lowering of coastal forests into the tidal zone have outermost growth rings that formed in 1699, the last growing season before the tsunami.

Recent findings conclude that the Cascadia subduction zone is more complex and volatile than previously believed. Geologists predict a 37 percent chance of a M8.2+ event in the next 50 years, and a 10 to 15 percent chance that the entire Cascadia subduction will rupture with a M9+ event within the same time frame. Geologists have also determined that the Pacific Northwest is not prepared for such a colossal quake. The tsunami produced by such an event could reach heights of 80 to 100 feet (24 to 30 m).

The date of the Bonneville landslide is an unresolved issue among people studying it. Some researchers promote a date around 1450, while others favor a date around 1700, which would connect the landslide to the 1700 Cascadia earthquake. Native American legends from the Klickitat tribe describe an earthquake that shook so violently that a huge bridge fell into the river, creating the Cascades Rapids of the Columbia River Gorge. The legends date to the early 18th century.

# <mark>∔References</mark> :

- www.geocaching.com
- www.listverse.com
- www.google.com/maps/place
- www.500questions.wordpress.com
- www.wattsupwiththat.com
- www.en.wikipedia.org
- www.decadevolcano.net
- www.kywalker.cochise.edu
- www.geosci.usyd.edu.au
- www.umsphere.wordpress.com
- www. 500questions.wordpress.com
- www.nationalgeographic.com